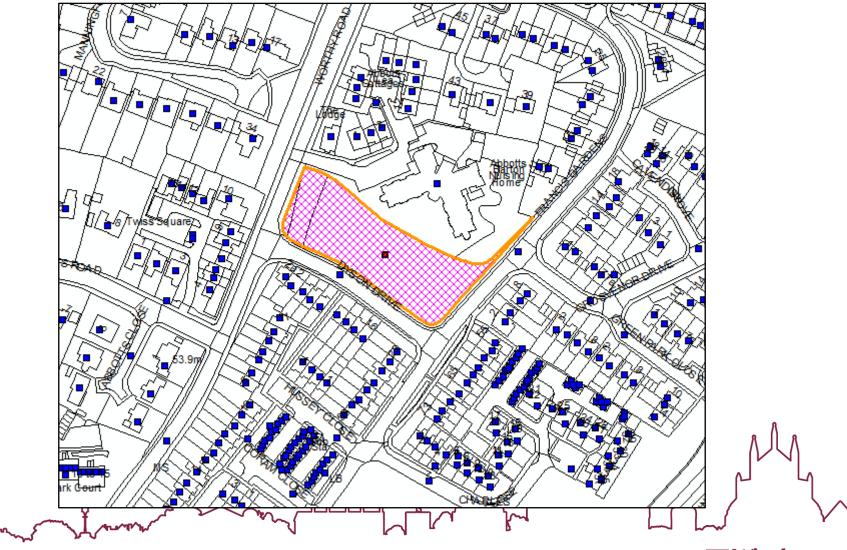
22/01725/FUL – SITE 7 LAND OFF DYSON DRIVE, WINCHESTER, SO23 7HN.




Winchester City Council

PROPOSED BLOCK PLAN



SATELLITE VIEW




PROPOSED ROOF PLAN

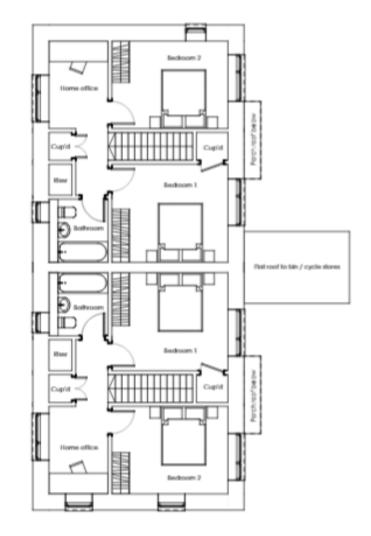


PROPOSED LANDSCAPING



PLOTS 1 AND 2 FLOOR PLANS





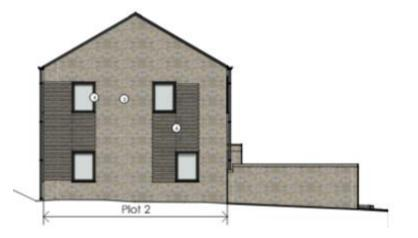
PLOTS 1 AND 2 ELEVATIONS

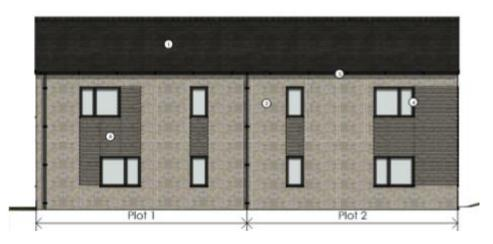


Plot 2 Plot 1

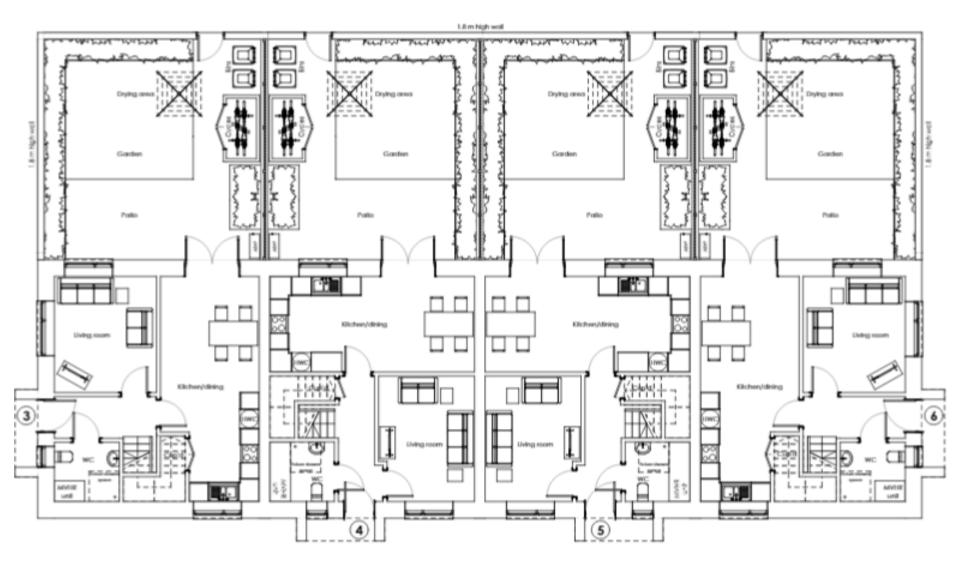
fols 1-2: North East Elevation

Plots 1-2: South East Elevation

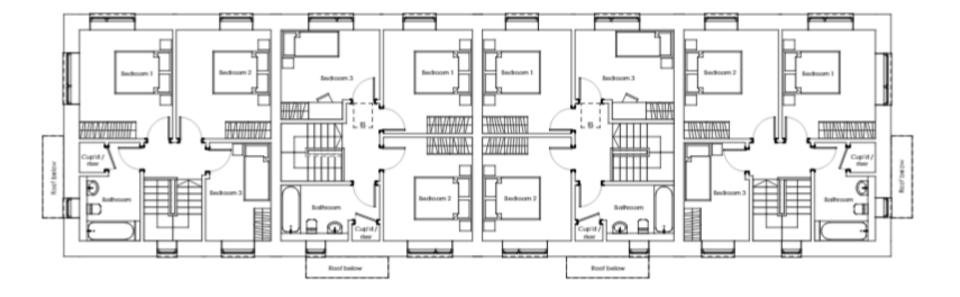




PLOTS 3-6 GROUND FLOOR PLAN



PLOTS 3-6 FIRST FLOOR PLAN



PLOTS 3-6 ELEVATIONS



Plats 3-4: South West Elevation (front)



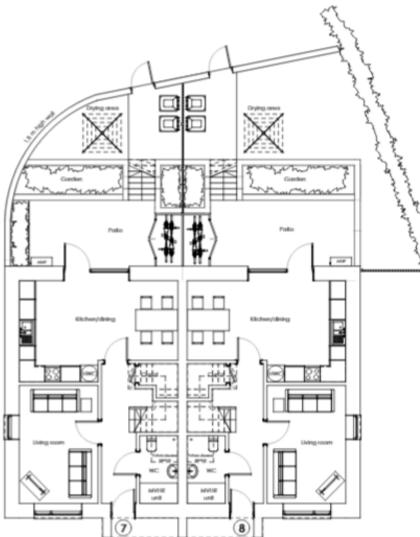
PLOTS 3-6 ELEVATIONS




Plat &: South East Elevation (side)



PLOTS 7-8 FLOOR PLANS





PLOTS 7-8 ELEVATIONS





Nots 7-8: North East Elevation (side)

Plots 7-8: South East Elevation (front)

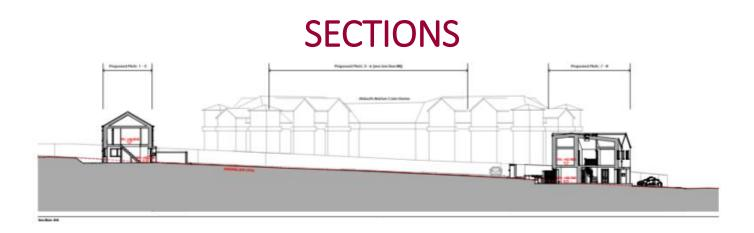


Nots 7-8: South West Elevation (side)

Plots 7-8: North West Elevation (rear)

STREET SCENE FROM DYSON DRIVE










PHOTOS – WESTERN BOUNDARY WITH WORTHY ROAD



PHOTOS – JUNCTION OF DYSON DRIVE AND WORTHY ROAD



PHOTOS – VIEW FROM DYSON DRIVE



PHOTOS – JUNCTION DYSON DRIVE AND FRANCIS GARDENS



PHOTOS – JUNCTION DYSON DRIVE AND FRANCIS GARDENS



PHOTOS – FRANCIS GARDENS



PHOTOS – FRANCIS GARDENS



PHOTOS – FRANCIS GARDENS LOOKING SOUTH-WEST



PHOTOS – FRANCIS GARDENS LOOKING NORTH-EAST

